







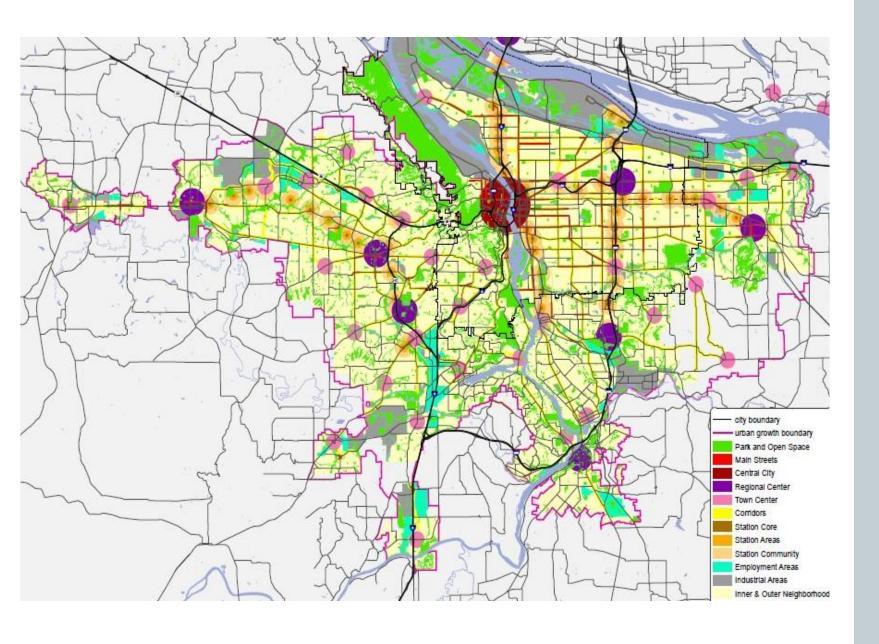
The looming threat: sprawl and more congestion

The policy tools:

the Urban Growth Boundary,

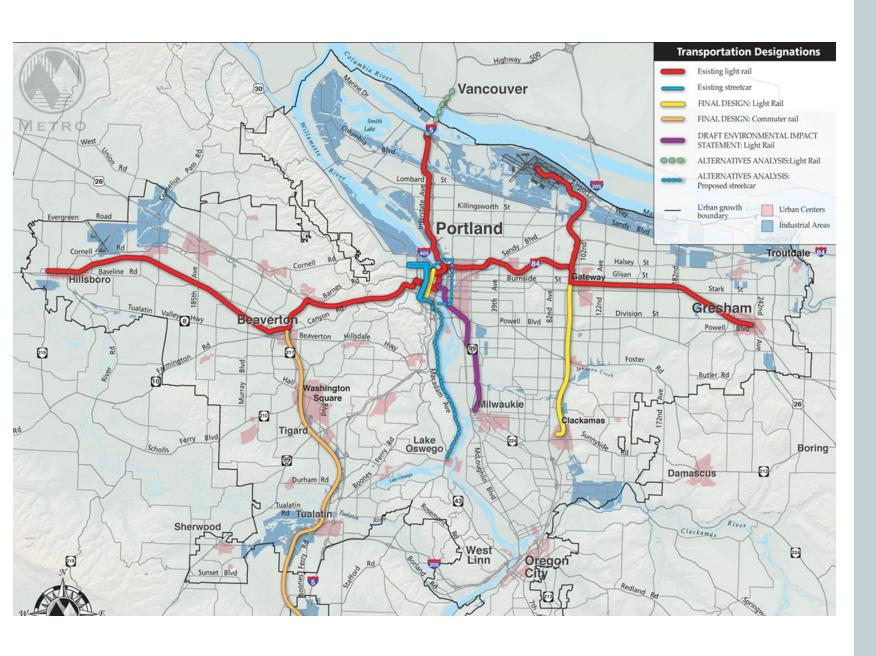
Regional Planning,

and Transit

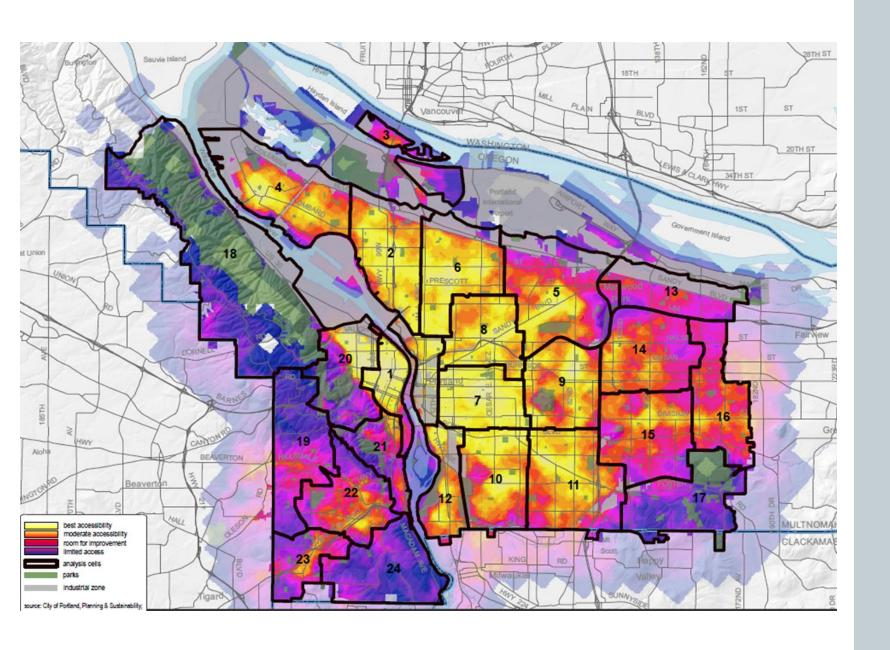


Clear and effective Urban Growth Boundary

"Centers and Corridors" urban form for the region




Linking the Centers with Light Rail transit



In the core City:

Reinforcing traditional "20minute neighborhood" patterns

Taking a larger share of regional growth



Emphasis on redevelopment and filling in empty sites
















Intensive TOD development in targeted core areas, supported by local transit circulation





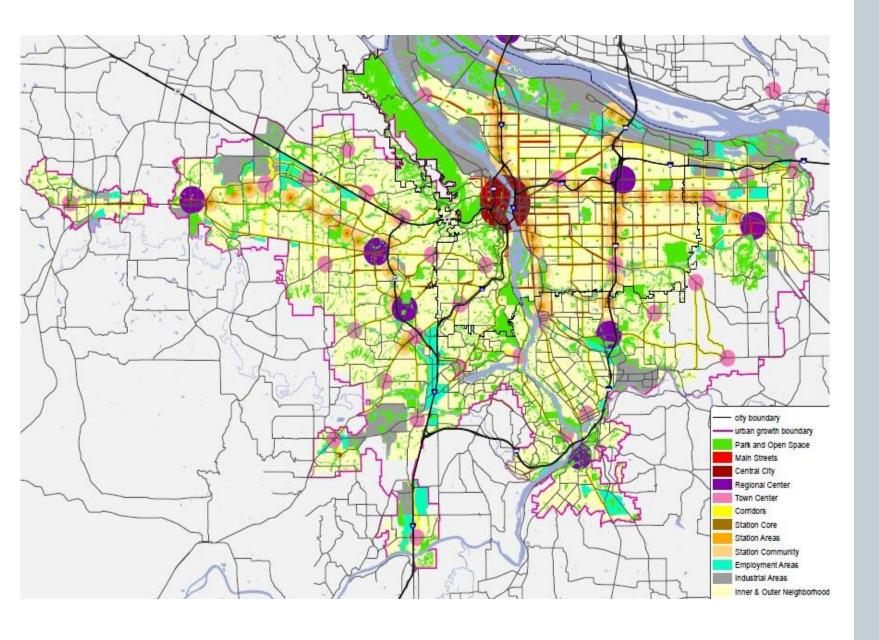




TOD Corridors as a city-wide strategy







Benefits not just for the Core City, but for smaller Regional Centers and Town Centers as well



